



un**g**un**kinning** an<mark>g</mark> a**ssimin**agan tamp

CRUISING THE INLAND

WATERWAYS OF

FRANCE AND BELGIUM

A guide to cruising the rivers and canals, with details of distances, moorings and facilities on each waterway

Save 20% on first year membership of the CA!
See page 217 for details.



CA House, 1 Northey Street, Limehouse Basin, London E14 8BT

Tel: 020 7537 2828 Fax: 020 7537 2266

Email: eiws@theca.org.uk

Website: https://www.theca.org.uk/public/sections/eiw

© Cruising Association 2023

First published 1975
Twenty-seventh edition 2023
Updates to October 2022

All rights reserved. No part of this publication may be reproduced, stored in a retrieval system, or transmitted in any form or by any means, electronic, mechanical, photocopy, recording, or otherwise, without prior written permission of the Cruising Association.

Cruising the Inland Waterways of France and Belgium

his Guide is updated each year by Cruising Association (CA) members actively cruising the waterways and has the advantage that it is very much more detailed and up to date than other published guides. It also indicates what moorings are *like*, not just their location. When using the PDF version of this guide and online, you will find that the numerous hyperlinks in <u>green</u> enable you to access a considerable amount of additional information from sources on the internet. Where mooring locations are indicated in <u>red</u>, this signifies that they are included on <u>CAptain's Mate</u>, the CA's proprietary information sharing app (see page 219), ensuring that members have the latest available information on waterways, mooring locations (many with photos) and facilities and enabling them to submit updates for inclusion in the app.

If not already a CA member, please see page 217 for details of how you can join us and get these and other benefits with 20% off your first year's membership!

About the Editor

Gordon Knight spent 25 years in the public relations industry, latterly as joint founder and managing director of a top 10 UK PR company (floated in 1987, sold in 1991), then as an independent issues management consultant 'until it got in the way of sailing'. A CA member since 2013, Gordon spent 40 years cruising under sail, mostly in his Oyster 435 ketch *Athene of Lymington* in Northern European waters and throughout the Mediterranean. During that time he was an active administrator on the World Cruising Wiki, largely creating several Mediterranean sections as well as contributing to CA Cruising Reports. In 2015 he purchased a Nowee 38, *Cheyenne of Lymington*, and now spends much of the year cruising the inland waterways of France and Belgium with his wife Soophy. He is a member of the CA's European Inland Waterways Section (EIWS) and writes or edits all the Section's publications. He is also author of 17 full-colour photo guides to the French waterways available in both printed and PDF format from the Cruising Association website at https://www.theca.org.uk/catalog/735.

Front cover photograph: mooring at Sarreguemines on the Canal de la Sarre (©Gordon Knight)


Cruising Association Disclaimer

The Cruising Association, its officers, members and the editors make no warranty as to the accuracy or reliability of any information contained in this publication and accept no liability for any loss, injury or damage occasioned to any person acting or refraining from action as a result of the use of such information or any decision made or action taken in reliance or partial reliance on it save that nothing contained in this publication in any way limits or excludes liability for negligence causing death or personal injury or for anything which may not legally be excluded or limited.



Introduction	4
Before You Go	6
Cruising Routes	9
Your Boat	12
Equipment	15
Practical cruising information	18
Supplies	24
Communications	26
FRANCE - Index of waterways	28
BELGIUM - Index of waterways	180
DEFINITIONS & GLOSSARY	212
FURTHER SOURCES OF INFORMATION	213
CRUISING ASSOCIATION MEMBERSHIP OFFER	217

INTRODUCTION



he rivers and canals of France and Belgium are a very fine cruising area, providing some 8,500 kilometres of waterways. They can be used as a way through to the Mediterranean but many now just enjoy the wide variety of inland cruising available.

Here are just a few of their attractions.

- Calm waters little need to worry about weather forecasts and gale warnings
- Beautiful and varied scenery rolling farmland, vineyards, forests, deep gorges
- Fascinating little villages
- Fine towns, where you can often moor near the centre more easily than you could park a car
- In larger cities, easy access to theatres, concert halls and other places of cultural interest
- Modest costs, even after licence fees and mooring charges
- Incomparable food and drink

Many routes, including round trips, can be worked out from the maps. Some of the finest canal scenery is in eastern France, especially on the Canal du Rhône au Rhin and the Canal des Vosges. In France, the national navigation authority, the <u>VNF</u> (Voies Navigables de France) is responsible for the running of most of the waterways. It now concentrates its resources on the routes with significant commercial traffic, such as the Seine and canals in the north, and is actively working to devolve responsibility for the predominantly recreational waterways to the local regions although it will share funding and expertise with them to undertake maintenance and refurbish locks. The regions are keen to improve the waterways as a tourist attraction and in recent years previously unnavigable canals (such as the Canal de l'Oise à la Sambre and the Canal des Ardennes) have been re-opened and facilities improved. However, in some areas maintenance has not kept pace with deterioration and we report areas where depth at moorings is only 1.4m or even 1.2m, when it would have been 1.8m a decade ago.

.

Sadly, two further factors have conspired to make navigation of the canals more challenging than previously. Climate change and increasingly dry summers mean that water levels in several canals, especially in the north and east of the country, can run very low by late summer and restrictions or even closures are becoming more and more common. The situation has not been helped by the Covid-19 pandemic: with very little traffic for almost two years, weed growth has choked a number of smaller canals and clearing it is an uphill task for the VNF, since it often regrows as fast as it is cleared.

French lock hours vary from waterway to waterway, but as a general rule most will open during the summer from 08.30 or 09.00 to about 19.00, sometimes with an hour for lunch where locks are manually operated. Times do vary and should be checked with the **VNF website**, or with lock keepers locally.

The situation in Belgium is rather better. Almost all the waterways handle some freight, and tend to be well maintained. There is also a far more positive attitude to small waterways. As well as providing interesting cruising in their own right, the Belgian routes provide convenient links into both the Netherlands and France.

With the decline of commercial traffic through the rural canals, some infrastructure such as shops, restaurants and fueling points has been lost, but it is still possible to eat well and at fairly modest cost. In revising these notes, we have tried to offer more information about restaurants and shops, especially in rural areas. Cooked dishes from the local *charcuterie* or supermarket can ease the ship's cook's burden. A well stocked store cupboard is helpful and canned or bottled prepared dishes such as *Cassoulet* and *Coq au Vin* are usually of good quality and a better flavour than might be expected. Many restaurants close on Mondays. The number of small bakers has not declined as fast as that of general food shops and they often open amazingly early. Sunday shopping is still fairly rare in France although many large supermarkets (and occasionally smaller ones) will often be open until lunchtime.

Mooring charges remain modest with just a few exceptions such as Paris and ports close to the Mediterranean. Many small towns and villages provide free moorings as a way of encouraging travellers to stop and spend. Even where charges are made, they are relatively modest compared with coastal marinas.

Salt water sailors in many parts of Europe envy their inland waterways counterparts for being able to pursue their boating interests relatively free of cumbersome and expensive bureaucracy. The main requirement for European Inland Waterways is to hold an International Certificate of Competence (ICC) with the Code Européen des Voies de Navigation Intérieure (CEVNI) endorsement (see Permits & Certificates).

Navigating on canals can be hard work if you are in a hurry. Relax if you can, allow plenty of time. Things can go wrong in many ways, involving locks, navigational hazards, other boats, etc. Careful watermanship and constant vigilance are necessary at all times.

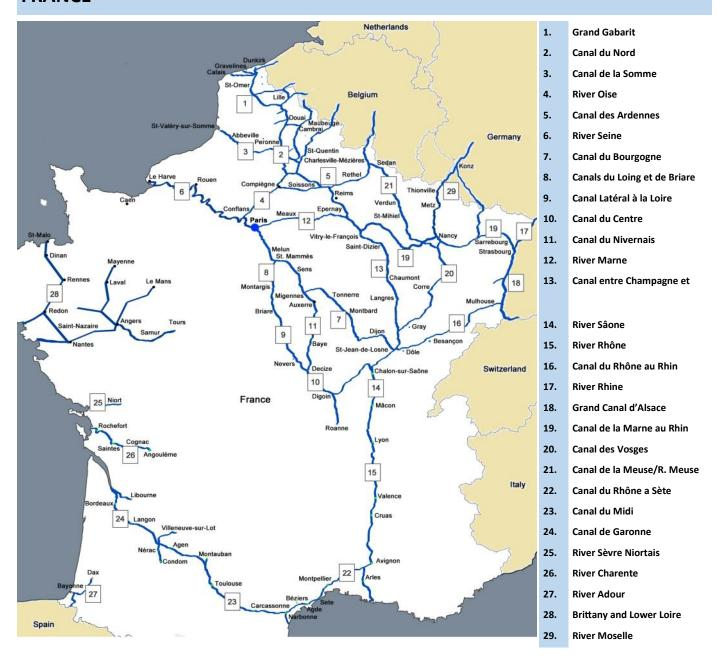
Weather patterns and when to go

Weather patterns are similar in Belgium and north west France, but warmer and more stable as you go east and south. Weather apart, the main considerations of when to go are:

- ♦ The time of year conditions vary greatly according to season
- The main routes to the Mediterranean rise to over 300 metres
- Navigation in the winter can be interrupted by seasonal canal closures or by ice
- In spring, floods can make some rivers difficult and even dangerous and closures can occur
- Very occasionally some stretches of canals may be closed due to high water levels

In a dry summer, water levels may be reduced, occasionally leading to canal closures, or boats may be asked to wait until two or more boats can lock through together

FRANCE



Prance offers a wide variety of inland cruising and each area is covered separately in this Guide. Using the many commercial maps available, exciting voyages can be planned to suit every interest. Circular routes can be found through the spectacular scenery of the Vosges, the Nivernais, along the upper Loire, along the Saône, and through the northern plains.

History from Roman times to the wars of the 20th century can be found in many places and the cities often offer central moorings within easy reach of their great cathedrals, winding streets and café society.

Cruises can also be centred on some of the great vineyard areas – Champagne, Burgundy, Sancerre, Chablis, Côtes du Rhône, Bordeaux and the Languedoc are all traversed by the inland waterways.

INDEX OF WATERWAYS

SEINE AND UPPER SEINE	31
River Seine	31
Upper Seine	38
La Petite Seine	40
YONNE AND NIVERNAIS	41
River Yonne	41
Canal du Nivernais	44
BOURBONNAIS	48
Canal du Loing and Canal de Briare	48
Canal Latéral à la Loire	52
Canal de Roanne à Digoin	56
Canal du Centre	57
BURGUNDY	60
Canal de Bourgogne	60
MARNE	65
River Marne	65
Canal Latéral à la Marne	69
Canal Entre Champagne et Bourgogne	71
SAÔNE AND RHÔNE	74
River Saône	75
River Seille	81
River Saône (continued)	82
River Rhône	85
Canal du Rhône à Sète	90
MIDI – BISCAY TO THE MED	93
Rivers Gironde and Gironne	93
Canal de la Gironne	95
Canal du Midi	98
River Baise	104
River Lot	104
BRITTANY	106
River Rance	107
Canal d'Ille-et-Rance	107
River Vilaine	109
Canal de Nantes à Brest	111
River Blavet	112
River Aulne	112

River Loire and River Maine	113
River Mayenne	113
River Oudon	114
River Sarthe	114
NORTHEAST FRANCE	115
Canal du Rhône au Rhin (Doubs)	115
Grand Canal d'Alsace and Upper Rhine	122
Canal de Colmar	123
Canal du Rhône au Rhin (Nord)	124
Canal de la Marne au Rhin	126
Canal de la Sarre and River Saar	135
River Moselle	140
Canal des Vosges	145
Canal de la Meuse (River Meuse)	149
NORTH FRANCE	152
Canal de Calais	153
River Aa	153
Canal de Bergues	154
Liaison au Grand Gabarit	155
La Lys	157
La Deûle	159
Canal de Roubaix and Canal de l'Espierres	159
Scarpe Supérieure	159
Scarpe Inférieure	160
River Escaut	160
Canal du Nord	160
Canal de Saint-Quentin	162
Canal de l'Oise à l'Aisne	164
River Aisne and Canal Latéral à l'Aisne	165
Canal de l'Aisne à la Marne	167
Canal Latéral à l'Oise	168
Canal de la Somme	169
River Oise	172
Canal des Ardennes	174
Canal de la Sambre à l'Oise	176
SOUTH WEST FRANCE	178
Sèvre Niortaise and La Charente	178
L'Adour	179

BELGIUM



- 1. Kanaal Nieuwpoort-Dunkerken
- 2. River Sambre
- 3. River Meuse
- 4. Canal du Centre
- 5. Canal Charleroi Brussels
- 6. Canal Ostend Gent
- 7. Albertkanaal
- 8. River Leie
- 9. River Bovenschelde (Haut Escaut)
- 10. River Dender

- 11. Julianakanaal
- 12. Gent Terneuzen
- 13. Kanaal Leuven Dijle
- 14. Kanaal Dessel Turnhout Schoten
- 15. Zuid-Willensvaart

elgium tends to be regarded by many cruisers as simply a route between the waterways of France and the Netherlands. Nevertheless, the 1,500km of inland waterways in Belgium traverse beautiful cities, passing remarkable feats of engineering, delightful scenery and pleasant stop-overs. Although many canals are heavily used commercially and some pass through industrialised areas, this is more than offset by scenery that equals anything seen in France. Belgian food is arguably the best in the world, as is their beer. There is much to interest the historian and, in particular, many battlefields from the Middle Ages onwards lie on or close to the canals and rivers. Indeed, the only real drawback to Belgium is the weather, which is decidedly Northern rather than Southern European.

Since 2007, pleasure craft are prohibited from using red diesel for propulsion. As pleasure craft can no longer use many of the refuelling points that primarily serve commercial craft, waterside refuelling points are now few and far between. Currently we are only aware of Antwerp, Antoing, Bocholt, Brussels, Comines, Dijksmuide, Liège, Nieuwpoort and Mol (Zilvermeer).

Belgium has good rail services, with over 65s benefiting from a €6 return fare between any two stations in the country. Flemish and French are spoken, depending on the region. If you do not speak the relevant language, English may well be preferred. See note in the Introduction. There are excellent cycle routes, particularly in the Flemish region. See www.fietsroute.org for local itineraries.

INDEX OF WATERWAYS

SOUTH EAST BELGIUM	183
Belgian Meuse	183
River Sambre	187
CENTRAL BELGIUM	189
Haut Escaut/Bovenschelde	189
Kanaal Bossuit-Kortrijk	190
Canal Nimy-Blaton-Péronnes	191
Canal du Centre	192
Canal Charleroi-Brussels	193
Zeeschelde (sea canal)	194
Canal de Pommeroeuil à Condé	195
Canal de Roubaix and Canal de l'Espierres	195
WEST BELGIUM	196
Canal de Furnes and Kanaal Nieuwpoort-Dunkerken	197
Plassendale Kanaal	197
Lokanaal, River Ijser and Kanaal Ieper-Ijzer	198
Canal Oostende to Gent	198
Gent Ringvaart	200
Afleidingskanaal van de Leie	201
Kanaal Gent-Terneuzen	201
Moervaart	202
River Leie (Lys)	202
Dender and Canal Blaton-Ath	203
Zeeschelde (Escaut Maritime)	204
Zeeschelde (Escaut Maritime) to Antwerp	205
NORTH EAST BELGIUM	206
River Rupel and Beneden Nete	206
Kanaal van Bocholt naar Herentals	207
Kanaal Leuven-Dijle	207
River Dijle	207
Zuid Willemsvaart	208
Kanaal van Dessel over Turnhout naar Schoten	208
Kanaal van Dessel naar Kwaadmechelen	209
Kanaal van Beverloo	209
Schelde Rijnverbinding	210
Albertkanaal	210



Digoin to Chalon	112km	1.8m water,	Breil 2 and 3,

There is still a small amount of commercial traffic. The canal is subject to water shortages and may close early in the autumn.

Most locks are automatic. (See also Locks in Cruising Details). It is essential to enter and leave slowly. Some locks are full to overflowing, so low fendering is needed. Lock hours: mid-March to mid-November: 09.00 - 19.00. Mid-November to mid-March: Monday to Saturday 07.30 - 12.00 and 13.30 -17.00. Sunday 09.00 - 12.30 and 13.30 - 17.00.

Two types of lock a) 2.5m rise and b) approx 5m rise. Latter have floating bollards but these do not always keep pace with water and lines go slack at times of greatest turbulence. Mooring to central bollard not satisfactory, best to moor to two bollards if space. When ascending, if crew member can be spared to go ahead, this may be best arrangement.

FACILITIES SUMMARY (see individual entries for details)

Repairs and chandlery: Montchanin. Hire base: St-Léger-sur-Poui

Public transport: Railway stations at Paray-le-Monial, Génélard, Montchanin, Chagny, Chalon-sur-Saône

Fuel (nearby): Paray-le-Monial, St-Léger-sur-Dheune, Chagny

MOORINGS

Underlined port entries also act as links to CAptain's Mate, the Cruising Association's proprietary information sharing app (available to members only).

J PK 103-101.5 Paray-le-Monial

- a. Shallow halte at PK 103, with bollards only.
- b. Halte at PK 101.5 alongside parkland below lock 23. W&E on quay, shower block down bank on edge

of park. Depth 1.8m. €10 for 12m (2017).

Fuel at nearby service station; deliveries possible. Shops and restaurants. In July & August town hosts a pilgrimage. Railway station.

- PK 98 Pont-de-Bord Possible R bank mooring with stakes. Bins and picnic tables.
- PK 88 Bank with three bollards, close to Chateau de Digoine; worth a visit. Auberge across lock.
- PK 85 Palinges L bank quay with three bollards, W&E. Restaurant. Shops up hill.

PK 82 Génelard

- Basin below lock 16, both banks have quays with W&E. Price for 10m (2017): €10.
 Bollards very widely spaced. Depths R bank 1.5m 1.8m and L bank 1.8m.
- b) Grassy bank upstream of bridge. Widely spaced bollards. No facilities.

Restaurants, bars, boulangeries, supermarket and specialist tool shop. Market Sunday morning. Centre d'Interpretation de la Ligne de Démarcation beside basin (museum of the wartime division of France). Railway station; also buses connect to Montchanin.



Génélard basin (©Gordon Knight)

PK 65.5-63 Montceau-les-Mines Formerly a heavy industrial area, now being extensively redeveloped and with good shops in town centre. Lifting bridges downstream of Montceau-les-Mines are controlled by bridge keeper and camera with no pull ropes.

- a) Curving concrete quay at PK 65.5 for 2-3 boats with widely spaced bollards downstream of lifting bridge. Restaurant.
- b) Port de plaisance at PK 64 with W&E, toilets and showers, WiFi. Price for 12m (2017): €9. Tel: 03 85 69 00 00. Laundrette 5 mins. Good depth: 1.8m off outer pontoons, shallowing to about 1m close to quayside. Be aware of disco opposite the moorings open Thursday-Sunday evenings sometimes until 06.00.
- c) Large supermarket at PK 63 upstream of lock with shopping pontoon for one boat. Shops and restaurants. Market on quay on Tuesdays & Saturdays. Railway station.

PK 61 Blanzy R bank upstream of road bridge. Pleasant 50m quay for 4-5 boats with W&E. Free (2017). *Boulangerie*, pharmacy across bridge.

PK 51 Montchanin Bollards outside VNF offices, no facilities. Supermarket near (laundrette inside). Town centre 20 mins walk. Railway station. Around 2kms to TGV station with fast service to Paris and Lyon. English speaking marine engineer, Jeffrey Rénèl, offers spares procurement, repairs & *gardiennage*. Tel: 06 33 43 20 42.

There are no other satisfactory mooring places on the summit level.

Ecluse 2 Ravin *Epicerie* (open 7/7), *boulangerie*.

Ecluse 3 Fourneau Pharmacy. **Note:** bridge below the lock reported to have air draught of only 3.40m.

PK 46 Ecluse 6 Motte Quay above lock, good depth, opposite canal museum, no facilities.

PK 44 St-Julien-sur-Dheune R bank *halte* with 60m quay, nine bollards and two picnic tables. Depth 1.1m; centre 1.8m. Water tap outside *Mairie*. Restaurant & pleasant walk up to lake that feeds the canal.

PK 36 St-Bérain-sur-Dheune Halte with bollards and picnic tables. Good depth.

J PK 33 St-Léger-sur-Dheune

- Hire boat base plus quay for 3-4 boats. W&E, showers and pump out. Price for 12m (2017): €15 on bankside moorings. Depth from 1.8m - 1m by entrance to small basin. WiFi. Fuel at garage (5 mins). Restaurants, boulangerie, supermarket by railway station over bridge.
- b) L bank a few hundred metres downstream of the bridge bankside mooring with about 1.4m depth. Fuel at garage, 5 minutes. Restaurants, boulangerie, supermarket by railway station over bridge. Note: the St-Léger bridge and the next two downstream have only 3.45m air draught.

PK 26 Cheilly Basic halte.

PK 24 Santenay Basic but peaceful halte for 3-4 boats between locks 23 and 24, with 30m quay, good depth, picnic table and attractive views. Spring water tap. Popular with hotel barges. Village (15 mins) with shops and restaurants. Château does wine tours. Some local wine caves will deliver to boat. Pleasant 10kms cycle path through vineyards to Nolay.

J PK 20-19 Chagny

- a) Rural quay at PK 20 at small hire base. W&E. 10 mins to town centre.
- b) Good quay and pontoons at PK 19 in old canal Peace and quiet at Santenay (©Gordon Knight) basin with good depth. W & limited E. Price for 12m (2017): €15.



Fuel at supermarket 300m. Shops and restaurants 5 mins walk. Large market on Sundays. Base for several hotel barges. An important commercial centre of the Burgundy wine trade. Railway station.

PK 16.5 Rully Basic halte for one boat between locks 26 and 27. Wine village 2kms.

PK 8 Fragnes L bank 300m downstream of lock 34, 1.8m depth over 80m of gravelled quay and for about 12m farther at each end. Price for 12m (2017): €10.60, incl. W&E. Good showers €1.20. WiFi and laundry. Boulangerie and restaurant Fleur de Sel, closed in early season. Small market on Saturday.

PK 4 L'Embarcadère Shopping halte for two boats (LB) by large self-service restaurant spanning canal. Large supermarket and bricolage. Fuel.


PK 0 Chalon-sur-Saône Junction with the R Saône, 2kms north of Chalon. For port see River Saône.

CRUISING ASSOCIATION MEMBERSHIP OFFER

ood as this Guide is, why restrict yourself to the limited information available here when you could join us and receive the full benefits of membership (*including* free access to the annually updated online edition of this Guide)? The CA has an active and lively section, the **European Inland Waterways Section (EIWS)** dedicated to the interests of members cruising this area.

You'll have noticed in using this Guide that over half the mooring entries are shown in **red**. This means that members can access reports on the CA's unique <u>CAptain's Mate</u> app, which provides instant updates on the respective mooring locations (many accompanied with photos) that are posted by members cruising the inland waterways and enables them to submit updates for inclusion in the app. Over 150 such new reports are contributed every year, ensuring that members have the latest available information on locations and facilities

EIWS members also exchange information and cruising advice via the Section's forum, **European Inland Waterways Net**, hosted on the CA server, which is an especially valuable resource for cruisers new to the inland waterways.



This Guide is not the only cruising guide available free to **EIWS** members. A further 258-page publication, **50 Great Inland Cruising Routes in the Netherlands**, provides detailed information on over 50 cruising routes in the 12 different provinces of the Netherlands. It includes step-by-step navigation details for each route; bridge and lock opening procedures and times; descriptions of moorings and facilities; useful sources of information on every aspect of Netherlands cruising; a glossary of important Dutch terms, and tips offering unique insights into particular locations. It even corrects numerous errors to be found in other published guides and chart apps. Like the other guides, it includes dozens of useful hyperlinks to further information on Netherlands cruising.

A third 66-page guide, entitled **Through the Netherlands via the Standing Mast Routes**, provides detailed navigational information on 14 different routes by which yachts can transit the Netherlands. Covering nearly 1,000kms of waterways from Vlissingen near the Belgian border to Delfzijl close to the border with Germany, it includes maps, distance tables, lock and bridge opening hours and colour photos to help skippers plan their routes. Like all CA inland waterways guides, it also contains numerous hyperlinks to additional sources of information on the cruising routes.



A 54-page guide to **Cruising the River Moselle/Mosel** includes step-by-step navigation details for the river, including distances; bridge heights; lock dimensions and

VHF channels; descriptions of moorings and facilities and information on the sights, culture and visitor attractions. The route described

runs for 394kms from Neuves-Maison in France through Luxembourg and Germany (where it is known as the Mosel) to finally join the Rhine at Koblenz.

A 20-page **German Rhine Guide** covers about 700 km of the river, starting from the border close to the Swiss city of Basel and continuing downstream to Nijmegen just inside

the Dutch border. The guide is illustrated with colour photos and includes advice on navigating the challenges of the river safely, a listing of sources of useful information, and details of ports, harbours and fuelling points.



In addition to these major guides, the section also produces 17 illustrated mooring guides to the French inland waterways, covering the Canal du Centre; Canal du Loing and Canal de Briare; Canal entre Champagne et Bourgogne; Canal Latéral à la Loire; Canal Latéral à la Marne; the River Marne; the Upper Moselle; Canal du Rhône au Rhin; du Rhône au Rhin(Nord); de Colmar; Canal de la Marne au Rhin(Est); Canal de la Marne au Rhin(Ouest); Petite Saône; Canal de la Sarre and River Saar; Canal de l'Aisne à la Marne, Canal de l'Oise à l'Aisne, Canal de la Sambre à l'Oise and River Oise and Canal Latéral à l'Aisne and River Aisne.

A range of Information sheets can also be downloaded by members, including Sources of information on the European inland waterways; Summary of maps and guides for the French waterways; Planning for long-term cruising; VHF and ATIS (Automatic Traffic Information System); Tips for cruising the French inland waterways; Winterisation tips and the CEVNI rules.

Cruising logs produced by Section members are available online. The CA runs an annual competition to decide the best cruising log submitted by members that year and **EIWS** members have access to all the

logs of cruises on the inland waterways submitted for the competition.



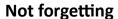
Details of possible **Layup locations** on the European inland waterways are provided to members via the CA website or **CAptain's Mate** app, an invaluable service when seeking places to leave a boat safely to return home for family commitments or for the winter months. Currently there are around 80 locations in Belgium, France, Germany and the Netherlands where boats may be left both in and out of the water.

A quarterly **Newsletter** keeps members briefed on Section activities and updates them on developments in the body of cruising information available. Finally, the

Section holds an **Annual Seminar and Lunch** at the CA's HQ in Limehouse Basin, London, with talks, demonstrations and discussions and, of course,

lunch. This is a great opportunity to exchange information with others on vital topics such as boat choice, regulations, moorings, layup locations, waterway depths and air draft and even practical details such as proximity of shops and helpfulness of marina staff. It is also an opportunity to meet and further friendships with other inland waterways cruisers.

For further information, visit the **EIWS** webpage at https://www.theca.org.uk/public/sections/eiw.



The CA has over 6,000 members around the globe, so - as you'd expect - offers a considerable number of additional benefits available to *all* its members, including:

- Quarterly full-colour 'Cruising' Magazine packed with useful articles on all aspects of cruising
- Monthly newsletters on CA matters
- Member discounts from nearly 150 marine suppliers of everything from boatyard and charter services, chandlery and clothing to electronics, training courses, holidays, insurance and more
- Comprehensive library and database of cruising information
- Website with over 16,000 pages of useful information
- Dedicated Regulations and Technical Services (RATS) team to monitor international, national and local regulatory and technical matters
- ♦ London-based clubhouse with bar/restaurant and inexpensive overnight accommodation

To obtain your 20% discount on first year's membership

Join us now, using the online membership application form at https://www.theca.org.uk/join. Once you arrive at the Payment Options page, enter the promotional code XXXXXX (no spaces) then set up a direct debit by providing your bank details. That's all you need do to get 20% off your first year's membership!



CAPTAIN'S MATE

ne of the most valued aspects of Cruising Association membership is the <u>CAptain's Mate</u> app, which enables members to exchange information and updates on literally thousands of mooring locations throughout the inland waterways and coastal areas.

Hundreds of new updates are submitted via the app each year in the form of Cruising Reports to help other members cruising in one's wake and these are automatically downloaded and saved to the app, together with an OpenSeaMap showing all the mooring locations, for offline use. Users can then search reports on mooring locations using the map, by location name or even by proximity to their current location using the inbuilt GPS on their device.

The app also features a novel **Find My Friend** feature to enable users to locate fellow CA members cruising in the same area and arrange meet-ups, exchange bang up-to-date alerts and tips or compare notes on moorings, navigation problems or harbour and marina charges.

Several members have saved themselves days or even weeks of wasted cruising time by receiving warnings of bridge and lock closures from fellow members via the app. An example of reports covering the area of Northern France is shown to the right.

All harbours and mooring locations in **red** in this guide signify that they are included on **CAptain's Mate**, ensuring that members have the latest available information on waterways, mooring locations (many with photos) and facilities and enabling them to submit updates for inclusion in the app.

The **CAptain's Mate** app is available free of charge to all CA members on both Apple and Android platforms. For further details check out https://www.theca.org.uk/ public/captainsmate.

Right: the CAptain's Mate app puts all the latest information on cruising destinations at one's fingertips.



